

Cuyama Basin Groundwater Sustainability Plan— Annual Report for 2019-2020 Water Year

2020 Hydrograph Excerpts Section 2.3

Prepared by:

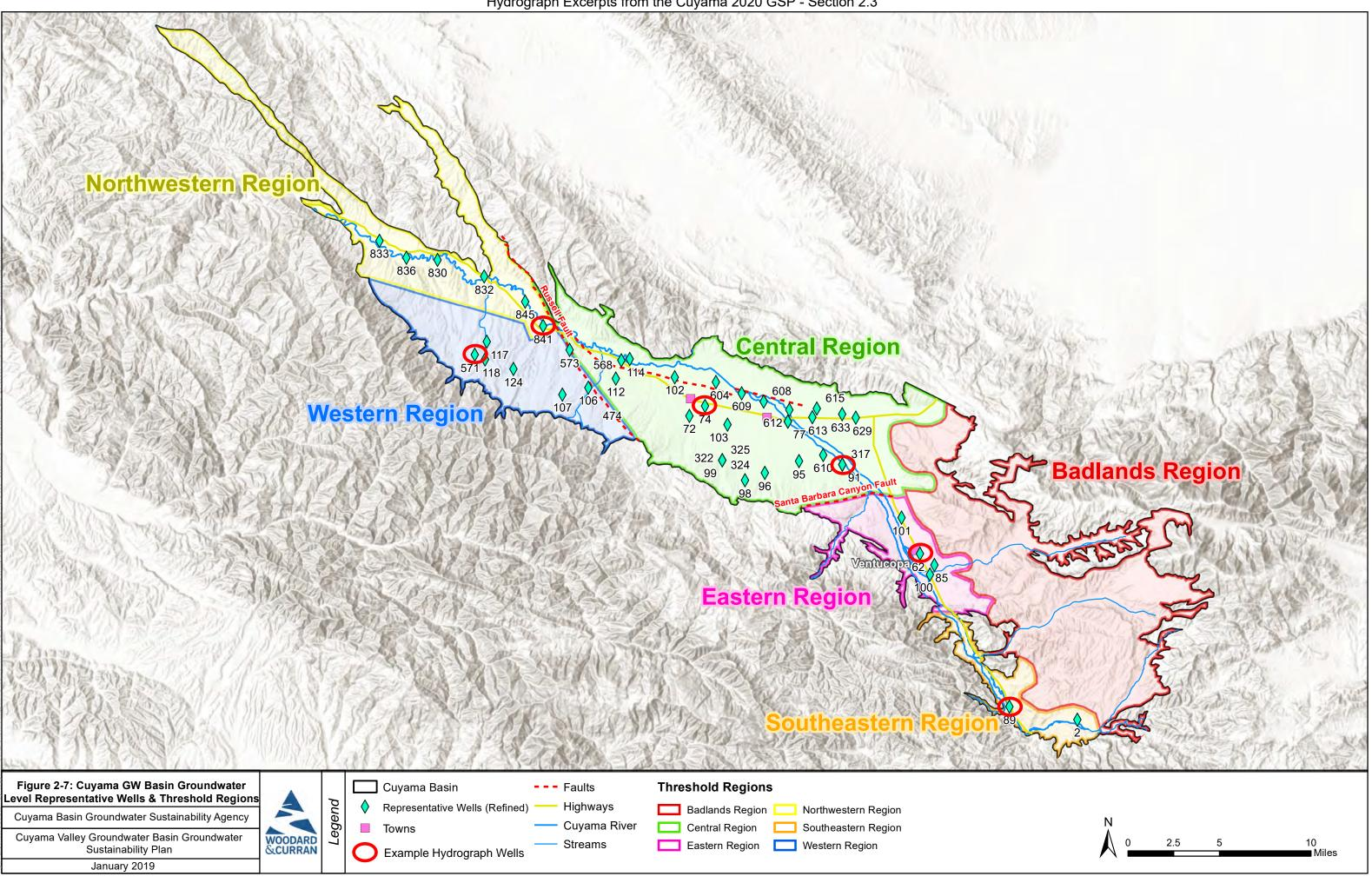


March 2021

Table of Contents

Hydrographs

- Cuyama GW Basin Representative Wells & Threshold Regions
- Example Well Hydrograph Northwestern Region
- Example Well Hydrograph Western Region
- Example Well Hydrograph Central Region
- Example Well Hydrograph #2 Central Region
- Example Well Hydrograph Eastern Region
- Example Well Hydrograph Southeastern Region



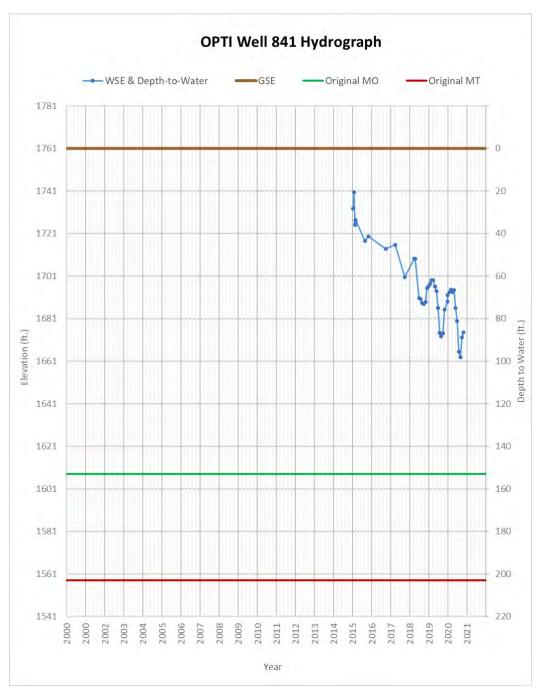


Figure 2-8: Example Well Hydrographs – Northwestern Region

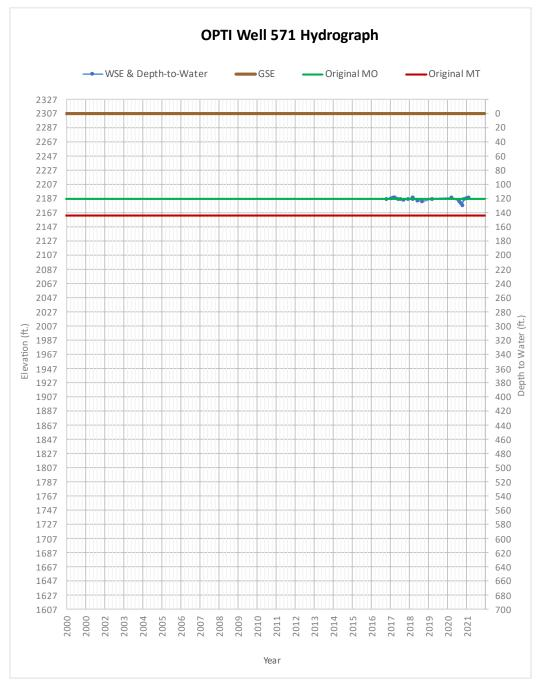


Figure 2-9: Example Well Hydrographs – Western Region



Figure 2-10: Example Well Hydrographs – Central Region



Figure 2-11: Example Well Hydrographs – Central Region

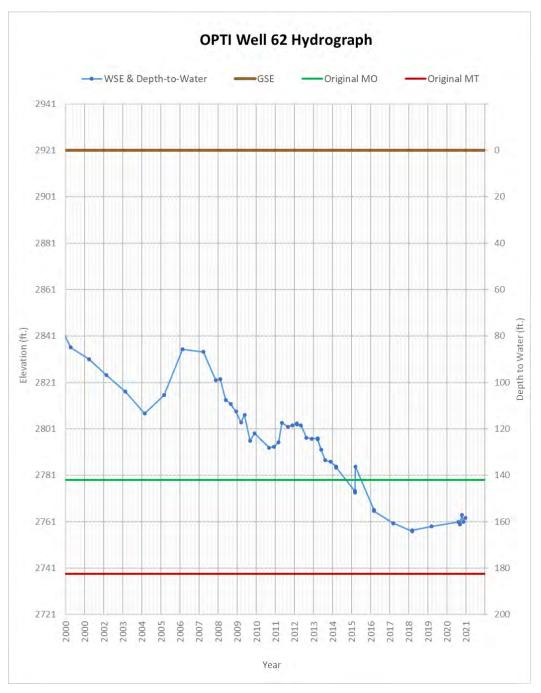


Figure 2-12: Example Well Hydrographs – Eastern Region

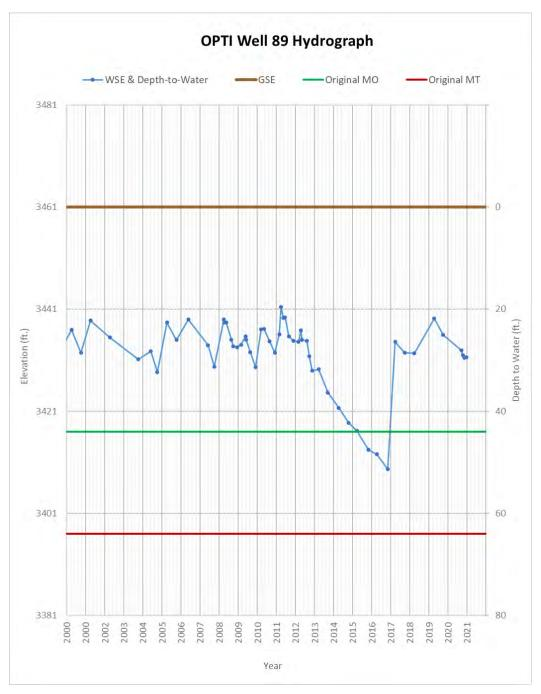


Figure 2-13: Example Well Hydrographs – Southeastern Region